An Introduction to Groundwater Issues at Mine Sites

Produced by:

R.V. Nicholson, Ph.D.



Topic 9: Detecting and Monitoring Groundwater Contamination





Types of Contamination

- Sources designed to discharge (septic systems)
- Sources designed to store (landfills, waste rock, ponds)
- Sources designed for transmission (pipelines)
- Discharge for other purposes (mine drainage)



Monitoring Groundwater Contamination

- How to locate contamination?
- How to sample and map contamination
- Classical approach
 - Monitor wells / topography / hydrology Analysis to map groundwater flow directions
 - Additional monitoring wells to define plume(s)
 - Sampling from wells



Site Specific / Modified Methods

Geophysics

- Electromagnetic methods
 - Rapid surface surveys identifies anomalies related to high conductance groundwater
 - Borehole methods for delineating vertical extent of plumes
- Shallow coring pore water extraction
 - Examples of tailing sampling in top 1 1.5 m of tailings
 - Hand core (auger)
 - Incremental sampling in profile
 - Extract pore water
 - Squeeze(awkward)
 - rinse (simple
 - Analyse for (pH, specific conductivity, others)



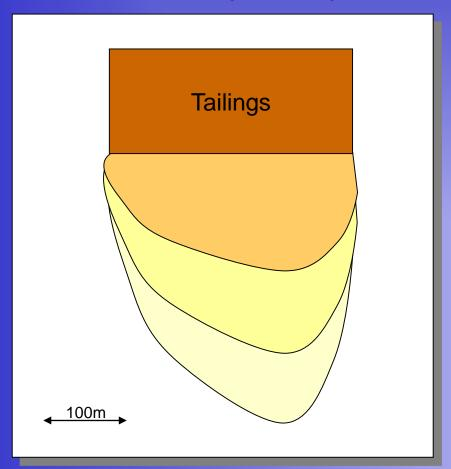
Site Specific / Modified Methods (con't)

- Mini piezometers
 - Used for shallow groundwater and seepage zones (including stream beds and lake shore areas)
- Seepage meters
 - Measure and collect seepage in streams and lake shore areas

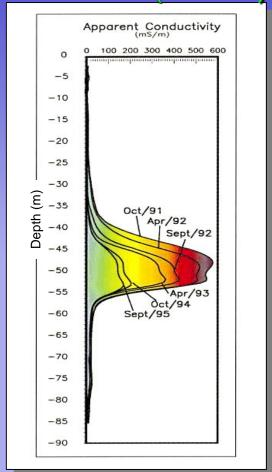


Geophysics: Electromagnetic Measurements

On Surface (EM-31)

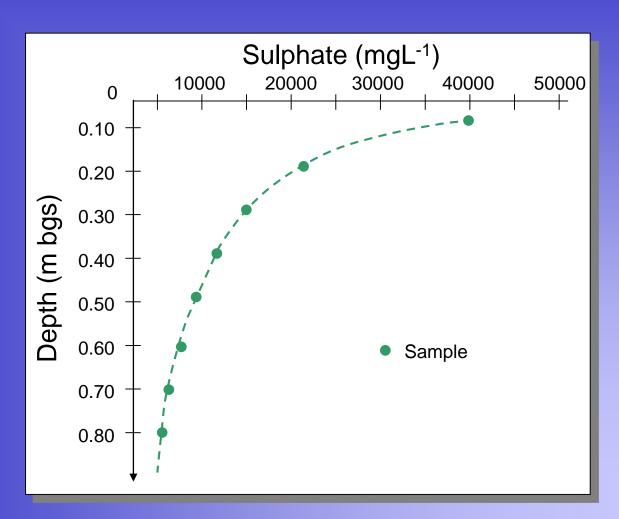


Down Hole (EM-39)



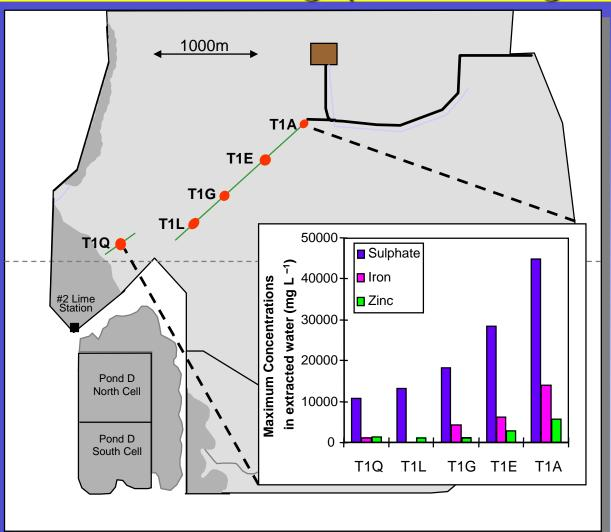


Shallow Coring (Hand Auger)



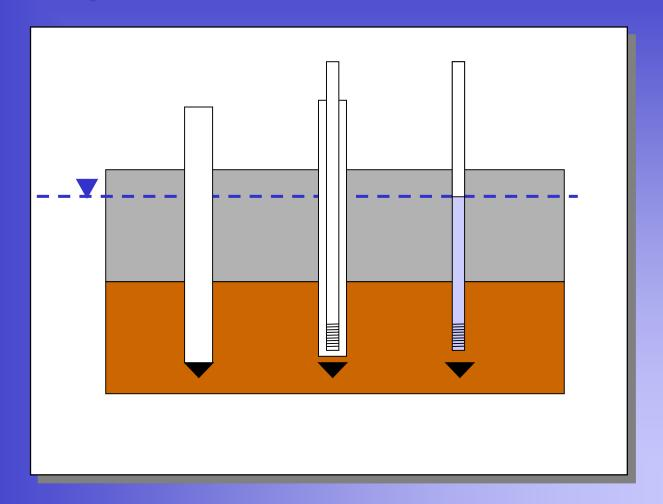


Shallow Coring (Hand Auger)





Mini-piezometers / Drive Points





Seepage Meters

